


Dr. Tom O'Brien, Director California LTAP Center tom.obrien@csulb.edu









## Center for International Trade & Transportation

connecting and empowering the trade and transportation workforce



















## The California Local Technical Assistance Program





The California LTAP Center is based at the Center for International Trade & Transportation (CITT) at California State University Long Beach

"We are keenly focused on expanding our Center's reach and engagement and to be more receptive and responsive to the needs of a broader range of local public agencies in California, including those of underserved and disengaged smaller, rural, and tribal communities."

— Tom O'Brien, Director, California LTAP



## What is California LTAP?

- FHWA/State DOT sponsored local technical assistance program (one of 51 centers nationally)
- Provide local, rural, and tribal road agencies with training, technical assistance, and technology transfer services to help them manage and maintain their roadway systems
- Mission: to improve the safety and performance of California's transportation systems by serving local agencies as the "place to go" for relevant information, resources, and training
- Dedicated to transferring innovative transportation technology and best practices to municipalities across the state
- DLA-managed partnership: CITT, TechTransfer, Sac State CCE

















## Who is California LTAP?





Administration, Outreach, Technical Support, Specialized Training



**Professional & Technical Training** 



Administrative & Compliance Training

District-1 - Eureka

District-2 - Redding

District-3 - Marysville / Sacramento

District-4 - Bay Area / Oakland

District-5 - San Luis Obispo / Santa Barbara

District-6 - Fresno / Bakersfield

District-7 - Los Angeles

District-8 - San Bernardino / Riverside

District-9 - Bishop

District-10 - Stockton

District-11 - San Diego

District-12 - Orange County



#### **Our Service Area**

- California's 600+ local public agencies (LPAs)
  responsible for maintaining the state's local and
  rural roadway systems & infrastructure
- 58 counties, 482 municipalities, 18 MPO/RTPAs, and 109 federally recognized tribal nations
- Represented as 12 statewide Caltrans Districts
- Includes LPA employees, agents, & contractors
- How well do your agencies work w/ Caltrans?
- Would process or compliance training help?



## Our Priorities & Objectives

- "1-stop shop" for training & technical assistance
- Build a community of local agency partners
- Connect w/ underserved, rural, tribal agencies
- Spotlight agency innovation & best practices
- Assess & address agency training needs/gaps
- Improve local agency experience w/ Caltrans
- Provide quick access to industry news, policies, regs, funding opportunities, & professional development
- How might CA LTAP better support your needs?





ABOUT TRAINING INITIATIVES RESOURCES NEWS/EVENTS CONTACT Q



#### Welcome to California LTAP's new digital home!

To become your one-stop shop for training and support, our team is building a comprehensive catalog of local agency training that covers everything from staff professional development to technical/engineering to regulatory and contract compliance. From this one catalog fand accompanying calendarly, you'll be able to register for courses offered in-class, onsite, and online across multiple providers.

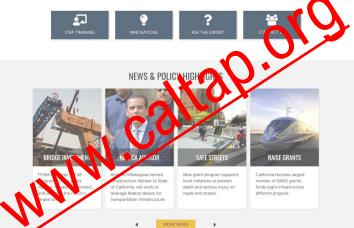
le're also bringing a new focus to California innovation by sharing on-the-job ingenuity and best practices captured from agencies across the state.

Jays to help get your job done easier and more efficiently.

nd to make sure you stay informed, we're also rolling o

- A national news/event aggregator for surface transportation professional
- A library of online video, publications, research, and tech transfer resources

We'll be unlocking new features and capabilities over the next couple of weeks, so consider subscribing to stay up on the latest developments. Any you have a request or feature you'd like to see, let us know!



#### **UPCOMING TRAINING & EVENTS**



## Popular Training Courses

#### Federal Aid Series

- Getting Your Federal Aid Project Started
- Requirement for Environmental Analysis
- Procedures for Right-of-Way Acquisition
- Federal-Aid Project Development
- Federal Rules for Contract Administration

#### Resident Engineering Academy

- Labor Compliance, DBEs
- Claims & Claim Avoidance, Change Orders
- Project Completion & Invoicing
- Local Agency / Resident Engineer Liability
- Construction Oversight Responsibilities
- Scope of Work, Safety/Traffic Control


#### Technical & Engineering

- Pavement Engineering & Management
- Asphalt Concrete Materials & Mix
- Seismic Design of Concrete Bridges
- Construction Inspection of Traffic Signals
- BRT: Planning, Design, and Operations
- Planning Fundamentals for CA Streets
- Fundamentals of Traffic Engineering
- CA Traffic Engineering License Exam
- Roundabouts: Balancing Safety/Mobility
- Sustainable Parking Management
- California MUTCD Overview/Updates



## **Specialized Training: SETA**

- Sustainable Engineering Training Academy for transportation planning & construction engineers
- Identify, calculate, & help mitigate the environmental impacts of construction projects, existing infrastructure
  - Calculating project carbon footprint
  - Construction contributions to climate change
  - Primary/secondary air pollutants, impact on biodiversity
  - Elements of Green Building & certification process
  - Structural health monitoring systems/applications
  - Using CalEEMod to calculate/document
- Focus on practical applications, critical thinking, innovation
- November pilot launch: now seeking industry participation





## Specialized Training: GIS

- Digital Storytelling: The Value of StoryMaps
  Inform, inspire, and contextualize narratives with rich features
  like embedded text, images, videos, etc.
- An overview of GIS concepts/applications for LPAs
  - Introduction to GIS technology for local public agencies
  - Communicating complex data to a non-technical audience
  - Overview of GIS technology & geospatial datasets
  - Overview of GIS StoryMaps & data visualization
  - Asset tagging, management, location awareness
  - Working with ESRI's ArcMap GIS platform
- Is your agency using GIS technology?



# ArcGIS StoryMaps

Storytelling that resonates

Transform your digital storytelling with custom maps.





## Engaging w/ CA LTAP

To find subsidized training, get technical assistance, or help us better understand your agency support needs:

- Visit our website: www.caltap.org
- Send us an email: <a href="mailto:cpace-californialtap@csulb.edu">cpace-californialtap@csulb.edu</a>
- Request assistance: <a href="mailto:scott.jakovich@csulb.edu">scott.jakovich@csulb.edu</a>
- Follow us on social media:
  - LinkedIn (California LTAP)
  - Facebook (CaliLTAP)
  - Youtube: (California LTAP)

How can LTAP Help?

Would training improve your processes or efficiency?

Is professional development a staffing priority?

What challenges your ability to access state/federal program funding?

Do you have a succession plan for employee turnover?

Any interest in an equipment loan program?

## California State DOT: Caltrans

# Daniel Burke CA Department of Transportation Division of Local Assistance (DLA) daniel.burke@dot.ca.gov



#### Caltrans DLA

- Serves over 600 local agencies
- \$3.5B delivery budget (2021-22)
- 1200 projects authorized annually
- 2021 LTAP accomplishments:
  - 6188 workers trained
  - 61 training sessions
  - 637 training hours





Dr. Tom O'Brien, Director California LTAP Center tom.obrien@csulb.edu



